# Introduction to GIS Data Structures

Geographical Information Systems (GIS) rely on a variety of data structures to represent and analyze spatial information. This slide provides an overview of the key types of GIS data, including both spatial and non-spatial formats.

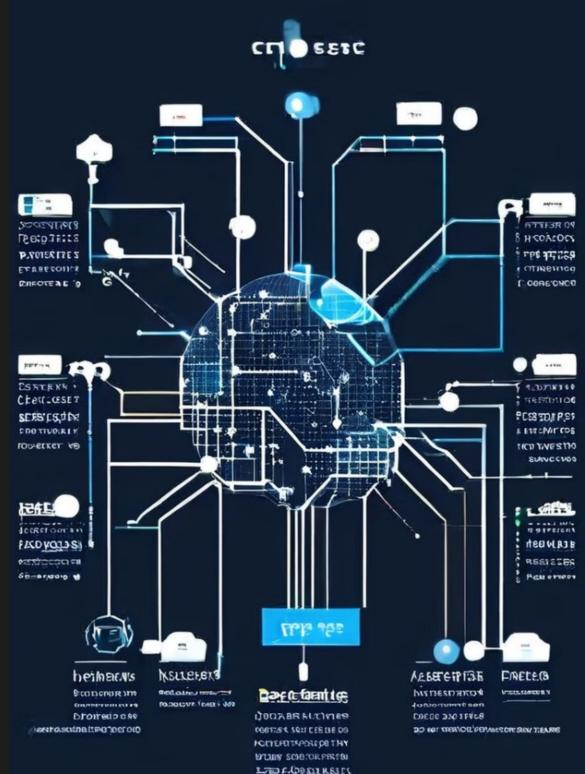


Dr. Jagdish Chand Asst. Prof, Geography Govt. College Sangrah



## Spatial Data Structures


Spatial data structures are specialized data models used to efficiently store, manipulate, and query geographic or spatial information in a Geographic Information System (GIS). They provide effective ways to organize and access spatial data based on its geometric properties and spatial relationships.



- E FADILI KESE

## Vector Data Structures

Vector data structures are a fundamental way of representing spatial data in Geographic Information Systems (GIS). They use discrete geometric primitives like points, lines, and polygons to model real-world entities.




### Raster Data Structures

Raster data structures represent geographic information as a grid of cells, where each cell contains a value. This approach is well-suited for continuous phenomena like elevation, precipitation, or temperature.




#### Quadtrees

Quadtrees are a spatial data structure used to efficiently store and manage two-dimensional data. They divide the space into four equal quadrants, creating a hierarchical tree-like structure.



#### Octrees

Octrees are a hierarchical data structure used to partition 3D space by recursively subdividing it into eight octants. This efficient spatial indexing method enables fast retrieval and processing of 3D spatial data.




#### **R-Trees**

R-trees are a type of spatial data structure used to index multidimensional data, such as the geographic coordinates of geographic features. They organize data into a tree-like hierarchy, allowing for efficient spatial queries and analyses.



#### Grids

Grids are a fundamental spatial data structure in GIS, dividing the geographic space into a regular array of cells or pixels. They are commonly used to represent raster data, where each cell holds a value such as elevation or land cover type.




# Non-Spatial Data Structures

In addition to spatial data structures, GIS systems also rely on various non-spatial data structures to manage and organize attributes and metadata. These structures provide efficient ways to store, retrieve, and manipulate non-geometric information.



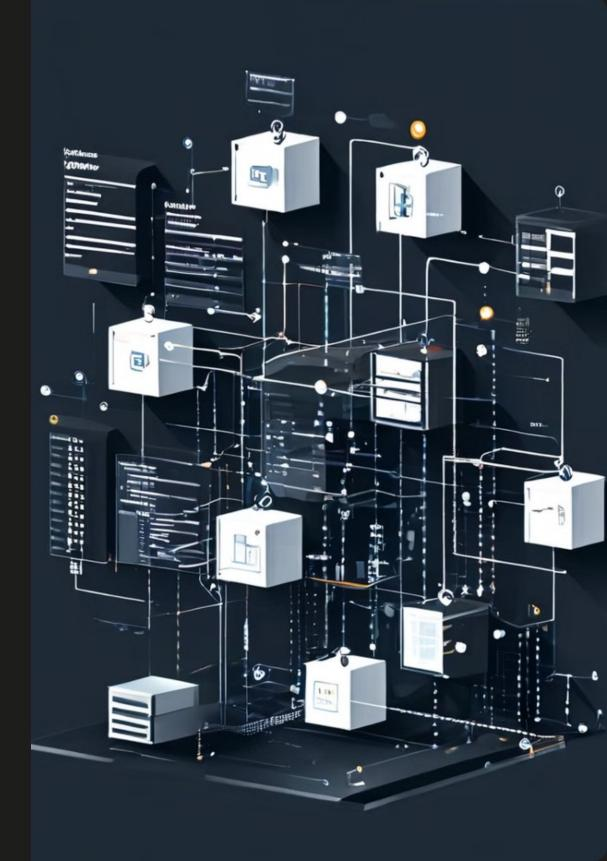
## Relational Databases

Relational databases are a widely used data storage and management system that organizes data into tables with rows and columns. These structured tables allow for efficient querying, relationships between data, and ACID (Atomicity, Consistency, Isolation, Durability) properties.



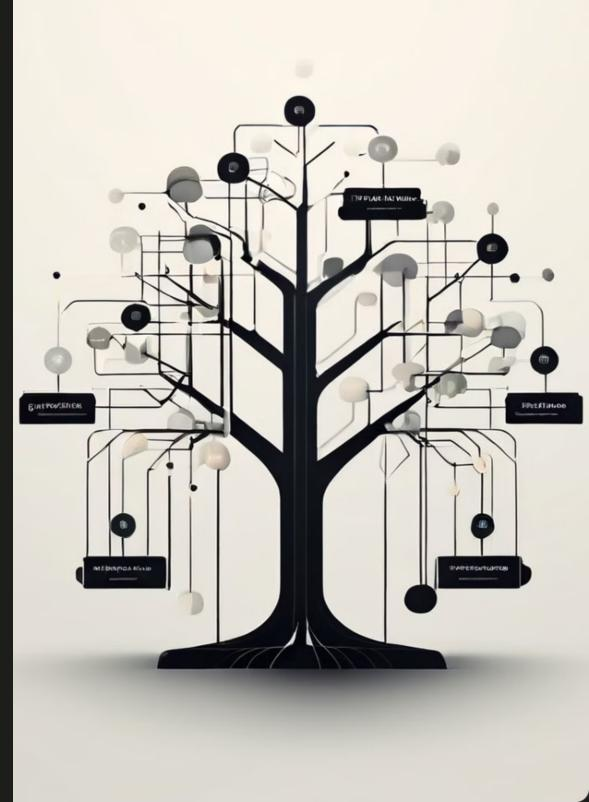
# Object-Oriented Databases

Object-oriented databases (OODBs) store data in the form of objects, rather than the traditional rows and columns of relational databases. This allows for more complex data structures and relationships to be modeled, making them well-suited for applications with hierarchical or nested data.



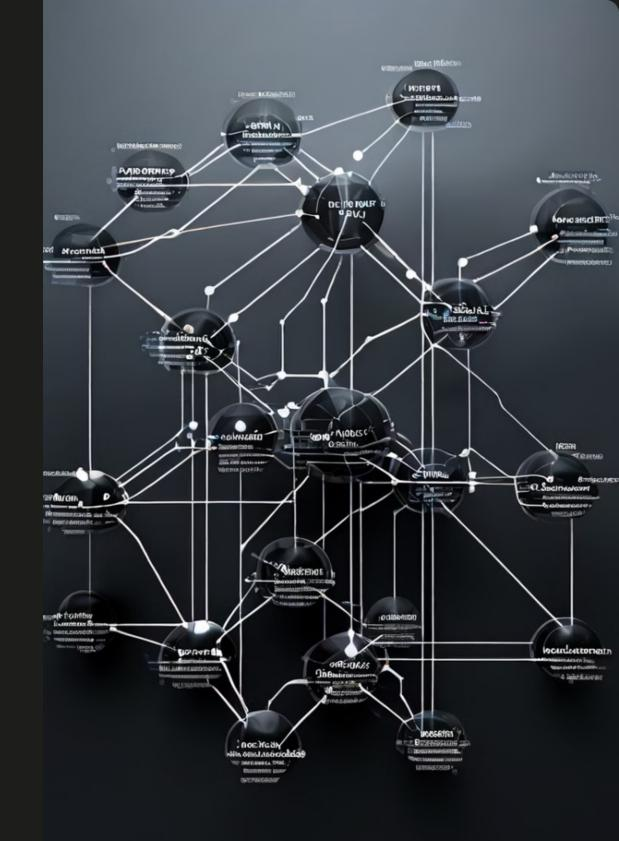
# Hierarchical Databases

Hierarchical databases organize data in a tree-like structure, with a root and branches of parent-child relationships. This allows efficient querying and retrieval of nested data, but can be rigid and difficult to modify.



#### Network Databases


Network databases are a type of non-spatial data structure that organizes data in a hierarchical, tree-like structure. They are well-suited for representing complex relationships between data entities.




#### **Flat Files**

Flat files are the simplest form of data storage in GIS. They store data in a tabular format, often as CSV or other delimited text files, without any additional structure or organization.













# Conclusion and Summary

In this presentation, we have explored the diverse range of data structures used in Geographic Information Systems (GIS). From spatial data structures like vectors and rasters to non-spatial structures like databases, we have gained a comprehensive understanding of the tools available for effectively managing and analyzing geospatial data.

